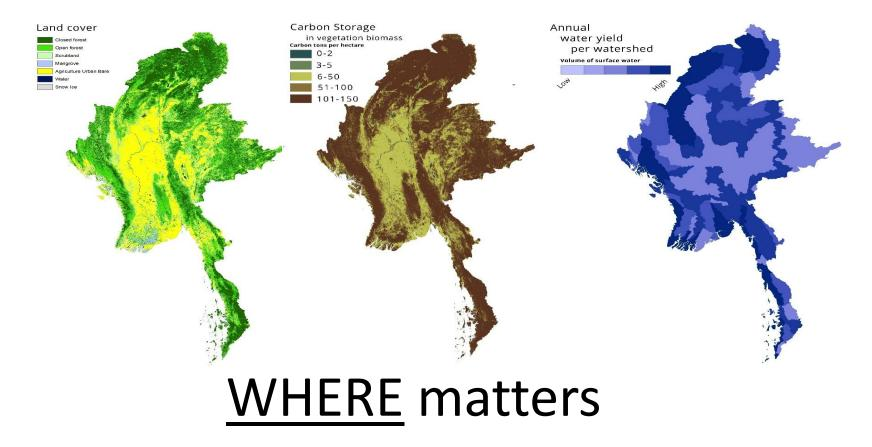


#### **Emily McKenzie**

## Lead - Natural Capital, World Wildlife Fund and the Natural Capital Project

### GIS Mapping & Modelling Tools

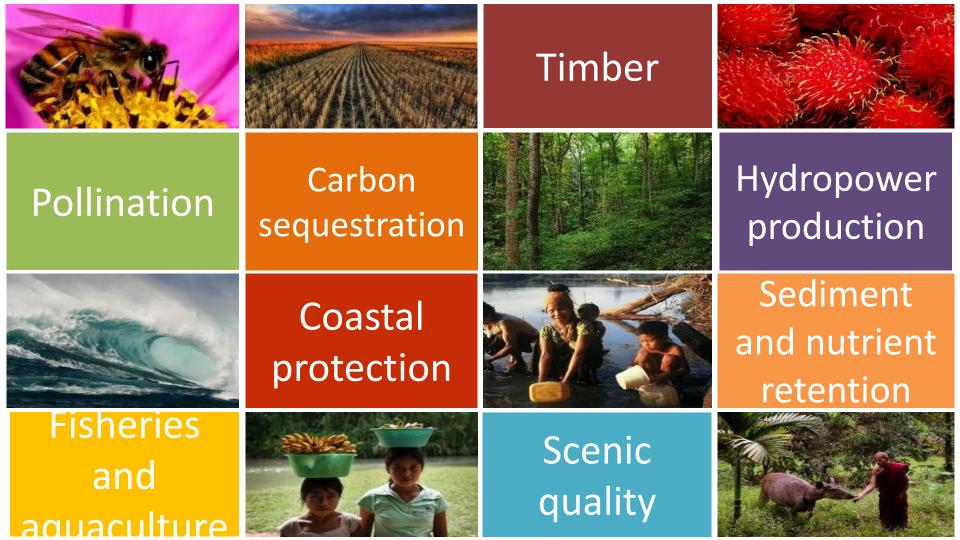


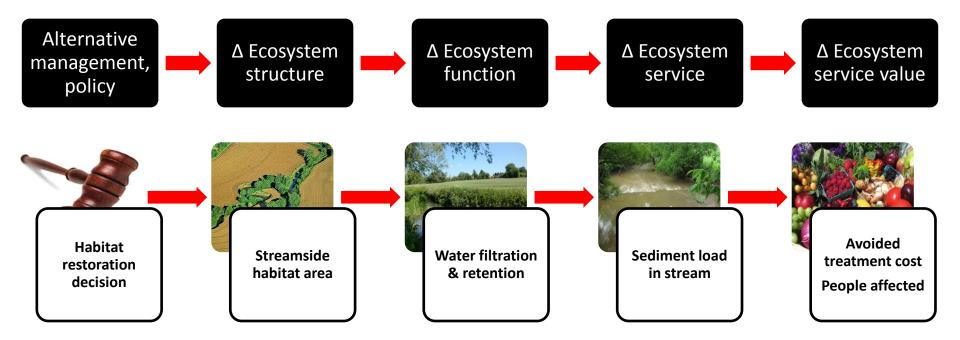
# Map, quantify and value multiple ecosystem services

### InVEST

integrated valuation of environmental services and tradeoffs

Free. Open source. <a href="http://www.naturalcapitalproject.org">ttp://www.naturalcapitalproject.org</a>





#### Used in many types of decisions

#### **Spatial planning**

#### Infrastructure for hazards

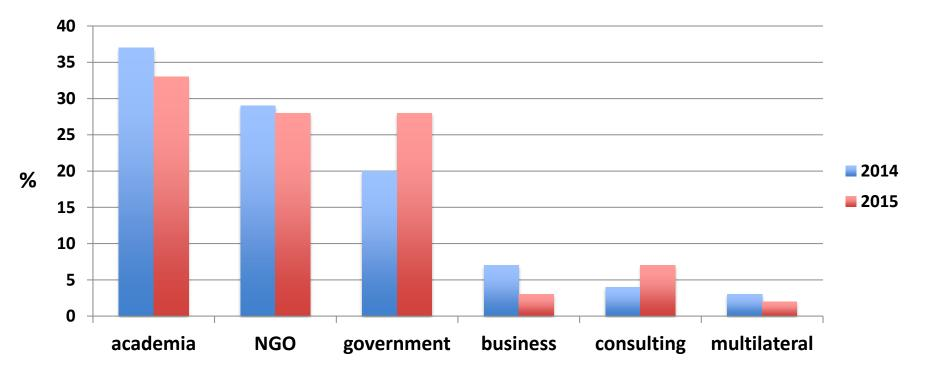
resilience

Private sector standards

Schemes to secure

freshwater

### Who is using (trained in) InVEST?



#### Differences among GIS & modeling approaches

Complex

One ecosystem service Location specific

Data demanding

Scale dependent

Snap-shot

Biophysical only

Simple Multiple services Applicable anywhere With minimal data Flexible scale Scenario based **Biophysical and economic** 

#### Many other models





# Gateway drug 'geitweidrʌg/

noun

1. A drug which supposedly leads the user on to more addictive drugs.



**•** THE WATER RISK FILTER

Visualize, identify, screen and prioritise risks & opportunities



examine Manage from Designation Planets

HE CORPORATE ECOSYSTEM SERVICES REVIE

Applications, Third-Party Developers

Ecosystem Service Model API







**Data Analytics** (ecosystem service models, software) Cloud Geo-processing Pipeline

Cloud Databases







